

LF000009-MIP-MA-MAN-NOT-

Rev: 43

Page 1 of 20

Project Title	Seagreen Wind Energy Ltd
Document Reference Number	LF000009-MIP-MA-MAN-NOT-0001

# Seagreen Offshore Wind Farm. Weekly Notice of Operations 41/2021

Issue Date - 11th October 2021.

Notice of Operations on Seagreen Offshore Wind Farm.

Work planned for the period 11-10-2021 to 17-10-2021.

Construction activities commenced on Seagreen Offshore Wind Farm on Thursday 17<sup>th</sup> December with works at the export cable landfall site. This notice will be updated weekly giving information of the progress and resources involved in the construction of the windfarm. The intention is to give notice of the activities involved in the construction phase of the project. Should anyone have any questions regarding construction operations we kindly ask that you put them forward well in advance.

The Seagreen Offshore Wind Farm is located in the outer Firth of Forth and Firth of Tay region of the North Sea. The site is situated approximately 17.5 nautical miles East-southeast of the Port of Montrose where the project Marine Coordination Centre will be located during the construction and operational phases. The first phase of the development will consist of 114 suction bucket foundation structures, with associated 114 10MW offshore wind turbine generators, 1 HVAC offshore substation platform, associated inter array and export cabling. The generated power will be transmitted to the National Grid via 3 subsea transmission cables making landfall at Carnoustie, Angus, to the Southwest of the development site. Grid connection will



LF000009-MIP-MA-MAN-NOT-

Rev: 43

Page 2 of 20

be achieved at the Tealing onshore substation. The second phase of the project will consist of 36 piled foundation structures, with associated 36 Wind Turbine Generators, associated inter array and export cabling and one additional 1 HVAC offshore substation platform. The phase 2 transmission cable is proposed to make landfall at Cockenzie, East Lothian (subject to appropriate licensing).

The Seagreen development site is highlighted below in red, the export cable corridor is highlighted in yellow.

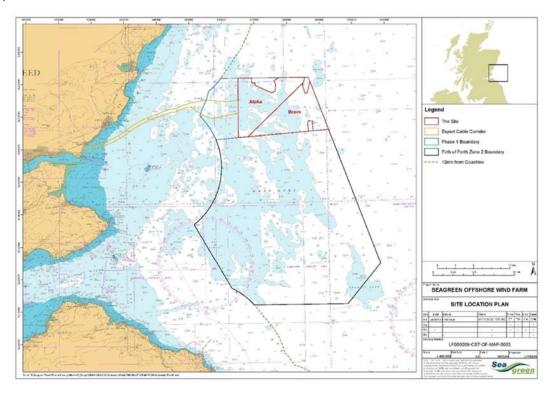


Fig 1 – Seagreen offshore wind farm location and export cable corridor.

# 1. Contact details for Marine Coordination

The following contact can provide more information if required.

Telephone Number (24/7 Operations)	+44 (0) 333 344 5255
Email for Marine Coordinator	seagreenmarinecoordination@sse.com
Address	Seagreen Wind Energy Ltd, Inchbraoch House  Montrose Port Authority, South Quay  Ferryden, Montrose, Angus  DD10 9SL



LF000009-MIP-MA-MAN-NOT-

Rev: 43

Page 3 of 20

# 2. Export cable works.

### 2.1 Export Cable Landfall works.

Export cable nearshore protection and diving support operations will continue this week. Works continue on the reinstatement of Carnoustie beach revetement and the trenching of the three export cable protection pipes. Further details are below in section 2.2. The landfall works area is shown below in Fig 2.



Fig 2 – Landfall works area located at Carnoustie Barry Golf Links.

### 2.2 Nearshore export cable protection and diving works.

On behalf of Seagreen Wind Energy Ltd, Nexans Norway Dykkerteknikk AS will deliver nearshore protection services and diving assistance in preparation for the pull-in of three export cables at the Carnoustie export cable landfall site.

Works continue at the export cable landfall site at Carnoustie beach as shown above in fig 2. A 272m self-submersible cable protection pipe has been connected to each of the 3 export cable ducts. The 3 self-submersible cable protection pipes will now be trenched awaiting export cable pull-in at a date to be confirmed.

Cable trenching and diving operations will take place from the MPV Sophie.



LF000009-MIP-MA-MAN-NOT-

Rev: 43

Page 4 of 20

Six temporary rock bag moorings have been placed on the seabed. They will remain in place and be used during the export cable pull-in. These temporary moorings will be surface marked by day-glo pellet buoys. The locations and coordinates of these temporary moorings are shown below in Fig 3 and Table 1.

Vessel Name – MPV Sophie	
General Description and Dimensions:	Multi Purpose vessel. 14.9m x 7.0m x 1.0m
Call Sign:	LK7943
MMSI:	258003500
Direct Bridge/ Masters Number	+47 928 35 222
Onshore Representative:	anders@dykkerteknikk.no; halvor@dykkerteknikk.no





LF000009-MIP-MA-MAN-NOT-

Rev: 43

Page 5 of 20

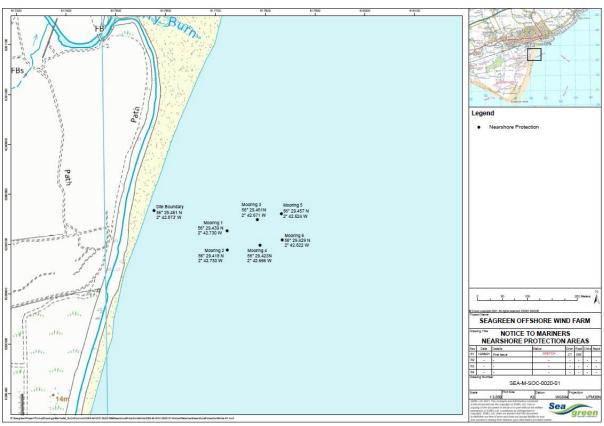


Fig 3

ID	Latitude (DDM WGS 84)	Longitude (DDM WGS 84)
Site Boundary	56° 29.461' N	2° 42.873' W
Mooring 1	56° 29.439' N	2° 42.730' W
Mooring 2	56° 29.418' N	2° 42.730' W
Mooring 3	56° 29.451' N	2° 42.671' W
Mooring 4	56° 29.423' N	2° 42.666' W
Mooring 5	56° 29.457' N	2° 42.624' W
Mooring 6	56° 29.429' N	2° 42.622' W

 ${\it Table 1-Temporary mooring coordinates}.$ 

# 2.3 Export cable pre-lay grapnel (PLGR) works.

Nexans AS will conduct pre lay grapnel runs along each of the three export cable routes between the export cable landfall site at Carnoustie, Angus and the offshore sub-station platform location within the Seagreen site boundary a shown below in fig 4.



LF000009-MIP-MA-MAN-NOT-

Rev: 43

Page 6 of 20

The PLGR vessel, Havila Phoenix is expected at site on or around the 16<sup>th</sup> of October with operations expected to be completed within six days weather conditions permitting. Further details of Havila Phoenix are below.

The pre-lay grapnel runs are required to identify and remove, where possible, any possible obstructions to export cable lay and burial operations. Any debris will be brought ashore for disposal.

The pre-lay grapnel run train, shown below in fig 5 will be deployed to the seabed using the vessels' crane and will be monitored via transponder and can be further monitored using a remotely operated vehicle.

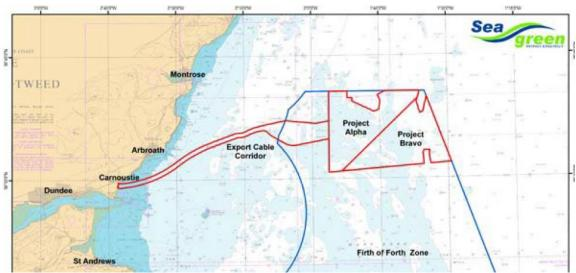


Fig 4 - Seagreen export cable corridor.



Fig 5 – PLGR train.

During this operation two turn-point anchors will be wet stored within the export cable corridor in the vicinity of the offshore sub-station platform location. These turn point anchors will be repositioned at a later date and used during export cable pull in works at the offshore sub station platform.

The turn point anchors will be wet stowed and later deployed in the positions indicated in fig 6, coordinates are shown in table 2. These turn point anchors will then be repositioned accordingly for each subsequent export cable pull-in operation.



LF000009-MIP-MA-MAN-NOT-0001

Rev: 43

Page 7 of 20

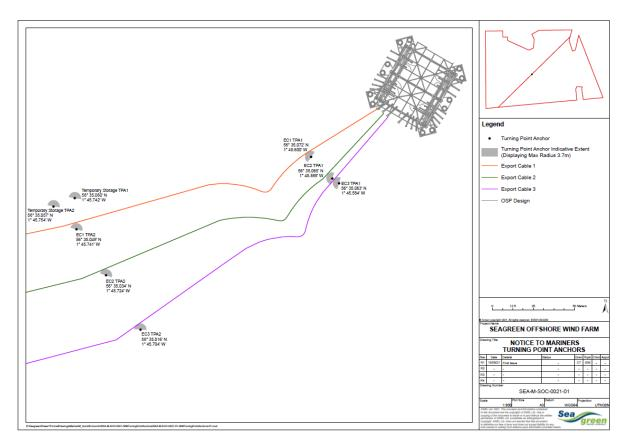


Fig 6-Turn point anchor wet-stow and deployment positions

Turn point Anchors.	Latitude (DDM WGS 84)	Longitude (DDM WGS 84)
Temporary storage – TPA1	56° 35.060' N	1° 45.742' W
Temporary storage – TPA2	56° 35.057' N	1° 45.754' W
Export cable 1 – TPA 1	56° 35.072' N	1° 45.600' W
Export cable 1 – TPA 2	56° 35.049' N	1° 45.741' W
Export cable 2 – TPA 1	56° 35.065' N	1° 45.588' W
Export cable 2 – TPA 2	56° 35.034' N	1° 45.724' W
Export cable 3 – TPA 1	56° 35.063′ N	1° 45.584' W
Export cable 3 – TPA 2	56° 35.016' N	1° 45.704' W

 ${\it Table~2-Turn~point~anchor~wet-stow~and~deployment~coordinates.}$ 



LF000009-MIP-MA-MAN-NOT-

Rev: 43

Page 8 of 20

Vessel Name – Havila Phoenix	
General Description and Dimensions:	Multi Purpose Offshore Vessel, 127.4m LOA, 23.5m beam, 5.8m draught
Call Sign:	LAMQ8
MMSI:	257721000
Satellite communications details	Inmarsat C – +881 677 771 113
Direct Bridge/ Masters Number	0047 23 67 78 80 0047 97 46 17 69
Onshore Representative:	Geir Korstrad, Nexans AS 0047 95 02 06 34



- 3. Pre-construction Unexploded Ordnance and Boulder clearance works.
- 3.1 Potential Unexploded Ordnance Identification Survey.

A Potential Unexploded Ordnance (pUXO) identification survey will take continue within the Seagreen Offshore Wind Farm site boundary. The vessel, Glomar Worker will utilise a ROV mounted magnetometer



LF000009-MIP-MA-MAN-NOT-

Rev: 43

Page 9 of 20

and video camera to conduct the survey of numerous targets to identify any possible UXO risk. Wind Turbine Generator positions, Inter Array Cable routes and 1 Offshore Sub-station location within the Seagreen site boundary will be surveyed.

Survey works are expected to be concluded by the end of October 21.

The Seagreen site boundary is shown in Fig 1, coordinates are shown below in table 3. Details of the survey vessel, Glomar Worker are shown below.

ID	Latitude (DDM WGS 84)	Longitude (DDM WGS 84)
01	56° 40.631' N	1° 43.829' W
02	56° 40.606' N	1° 36.151' W
03	56° 39.317' N	1° 36.884' W
04	56° 37.913' N	1° 36.151' W
05	56° 39.923' N	1° 34.627' W
06	56° 31.903' N	1° 29.311' W
07	56° 31.724' N	1° 33.882' W
08	56° 32.983' N	1° 34.195' W
09	56° 33.051' N	1° 35.583' W
10	56° 31.666' N	1° 35.352' W
11	56° 30.803' N	1° 56.378' W
12	56° 40.653' N	1° 56.226' W
13	56° 40.648' N	1° 52.170' W
14	56° 39.836' N	1° 51.101' W
15	56° 38.138' N	1° 46.249' W
16	56° 38.383' N	1° 45.181' W
17	56° 40.157' N	1° 45.487' W

Table 3 – Site Boundary coordinates.

Vessel Name – Glomar Worker	
General Description and Dimensions:	Survey vessel. 60.0m LOA, 15.6m beam, 4.5m draught
Call Sign:	3EKK8
MMSI:	352110000



LF000009-MIP-MA-MAN-NOT-

Rev: 43

Page 10 of 20

Satellite communications details	+87 0773281351 & +31 852088024
Direct Bridge/ Masters Number	+31 645027717
Onshore Representative:	Alexandru Lepadatu,  Alexandru.Lepadatu@subsea7.com  +31(0)61 057 48 75
Onboard Survey rep.	Alice Bamkin +44 (0)7845 554353



# 3.2 Unexploded Ordnance Disposal

The unexploded ordnance disposal campaign has now been completed, an update to the associated Notice to Mariners will be issued to stakeholders.

# 3.3 Boulder removal campaign

A boulder removal campaign will continue within the Seagreen Offshore Windfarm site boundary. The boulder removal vessel MMA Pinnacle is equipped with a ROV and integrated tine grab tool. The vessel will relocate boulders which are considered a hazard to the inter array cable routes and areas surrounding the wind turbine generator locations.

The works commenced on 30<sup>th</sup> August, a completion date will be promulgated when known.

Details of the MMA Pinnacle are shown below. The MMA Pinnacle is programmed to leave the work site this week, further details on a replacement vessel will be promulgated in due course.



LF000009-MIP-MA-MAN-NOT-0001

Rev: 43

Page 11 of 20

Vessel Name – MMA Pinnacle	
General Description and Dimensions:	Multi Purpose Supply Vessel with DP 2 capabilities
Call Sign:	9WNM1
MMSI:	533130779
Satellite communications details	+65 3163 2965
Direct Bridge/ Masters Number	+65 901 80775
Onshore Representative:	Guy Butler
On-board Survey rep.	Barry Sutherland






LF000009-MIP-MA-MAN-NOT-

Rev: 43

Page 12 of 20

# 4. Installation of suction bucket caisson jacket foundations.

Installation of 114 suction bucket caisson foundation jacket structures has commenced utilising the Heavy Lift Vessel Saipem 7000. The installation is expected to continue until September 2022. The foundation jacket structures will be towed from Nigg, in the Moray Firth. The Tug Nicobar will assist the Saipem 7000 with barge mooring operations. There will be various tugs and vessels utilised in towing the barges and associated operations. Further details are given below including the Saipem 7000. Examples of barge lifting operations and an installed foundation jacket structure is shown below.





LF000009-MIP-MA-MAN-NOT-0001

Rev: 43

Page 13 of 20

Vessel Name – Saipem 7000	
General Description and Dimensions:	Heavy lift vessel: LOA 129.9 x 87m Beam
Call Sign:	C6NOS
MMSI:	309461000
Satellite communications details	Inmarsat 00870773163946 V-Sat 00390252027520
Direct Bridge/ Masters Number	S7000.Captain@Saipem.com S7000.Marine@saipem.com
Onshore Representative: Frits Van Dorst Frits.vanDorst@subsea7.com +31 (0)62 972 54 02	



Vessel Name – Tug Nicobar	
General Description and Dimensions:	Tug: LOA 70.9 x 16.0m Beam
Call Sign:	ORRT
MMSI:	205684000
Satellite communications details	Sat +870 773 308935 Mobile +31 621 927 591
Direct Bridge/ Masters Number	nicobar-bridge@boskalis.com
Onshore Representative:	Frits Van Dorst Frits.vanDorst@subsea7.com +31 (0)62 972 54 02





LF000009-MIP-MA-MAN-NOT-0001

Rev: 43

Page 14 of 20

Vessel Name – EDT Hercules						
General Description and Dimensions:	Grouting Vessel: LOA 88.8m x 19.6m Beam					
Call Sign:	5BAM4					
MMSI:	210776000					
Satellite communications details	Mobile +44 2037 699906					
Direct Bridge/ Masters Number	hercules.bridge@edtoffshore.com					
Onshore Representative:	Frits Van Dorst Frits.vanDorst@subsea7.com +31 (0)62 972 54 02					



Vessel Name – Tug Eraclea					
General Description and Dimensions:	Tug: LOA 50.0m x 15.0m Beam				
Call Sign:	IITX2				
MMSI:	247278500				
Satellite communications details	Sat +870 773 130947 Mobile +39 345 280 8217				
Direct Bridge/ Masters Number	eraclea@augustea.com				
Onshore Representative:	Frits Van Dorst Frits.vanDorst@subsea7.com +31 (0)62 972 54 02				





LF000009-MIP-MA-MAN-NOT-0001

Rev: 43

Page 15 of 20

Vessel Name – AHT levoli Blue						
General Description and Dimensions:	Tug: LOA 70.0m x 16.0m Beam					
Call Sign:	IBYK					
MMSI:	247279900					
Satellite communications details	Sat +87 077 3913315 Mobile +39 348 096 0206					
Direct Bridge/ Masters Number	ievoliblue@gmail.com					
Onshore Representative:	Frits Van Dorst Frits.vanDorst@subsea7.com +31 (0)62 972 54 02					



Vessel Name – Tug Carlo Martello					
General Description and Dimensions:	Tug: LOA 55.4m x 15.5m Beam				
Call Sign:	IBCO				
MMSI:	247153600				
Satellite communications details	Sat +870 7731 30214 Mobile +39 335 806 9554 carlo.martello@augustea.com  Frits Van Dorst Frits.vanDorst@subsea7.com +31 (0)62 972 54 02				
Direct Bridge/ Masters Number					
Onshore Representative:					





LF000009-MIP-MA-MAN-NOT-0001

Rev: 43

Page 16 of 20

Vessel Name – Tug Kamarina					
General Description and Dimensions:	Tug: LOA 55.4m x 15.5m Beam				
Call Sign:	IITW2				
MMSI:	247278400				
Satellite communications details	Sat +870 773 130505 Mobile +39 345 281 1846				
Direct Bridge/ Masters Number	kamarina@augustea.com				
Onshore Representative:	Frits Van Dorst Frits.vanDorst@subsea7.com +31 (0)62 972 54 02				



Barge – Wagenborg 9 & 11, CC Atlantique, AMT Crusader, AMT Challenger,					
General Description and Dimensions:	Barge: LOA 122m x 36.5m Beam				
Call Sign:	n/a				
MMSI:					
Satellite communications details	n/a				
Direct Bridge/ Masters Number	n/a				
Onshore Representative:	Frits Van Dorst Frits.vanDorst@subsea7.com +31 (0)62 972 54 02				
The state of the s					



LF000009-MIP-MA-MAN-NOT-0001

Rev: 43

Page 17 of 20

Vessel Name – Forties Sentinel					
General Description and Dimensions:	Supply Vessel: LOA 61m x 15m				
Call Sign:	2IGM9				
MMSI:	235109554				
Satellite communications details	+31629725402				
Direct Bridge/ Masters Number	forties.sentinel@sentinel- marine.com				
Onshore Representative:	Frits Van Dorst Frits.vanDorst@subsea7.com +31 (0)62 972 54 02				



Vessel Name – Sea Gull						
General Description and Dimensions:	Supply Vessel: LOA 88.8m x 20m					
Call Sign:	LAGK8					
MMSI:	257504000					
Satellite communications details	+31 (0)62 972 54 02					
Direct Bridge/ Masters Number	Frits.vanDorst@subsea7.com					
Onshore Representative:	Frits Van Dorst Frits.vanDorst@subsea7.com +31 (0)62 972 54 02					



LF000009-MIP-MA-MAN-NOT-

Rev: 43

Page 18 of 20

# 5. Guard Vessel Deployment.

In line with foundation installation activities commencing Seaway 7 has deployed a site Guard Vessel. The Guard vessel will make six hourly VHF radio broadcasts containing information regarding the Seagreen development including installation activity, safety zone information and site demarcation buoyage information. The Guard Vessels' shall be relieved regularly, the first vessel to arrive will be Renown, FR246, further details are below.

Details of future Guard Vessels will be promulgated in this notice.

Vessel Name – GV Renown FR246					
General Description and Dimensions: Fishing vessel. 14.9m x 7.0m x 1.0m					
Call Sign:	GJLQ				
MMSI:	235001860				
Direct Bridge/ Masters Number	+44 7542 772777 renownfr246@hotmail.co.uk				
Onshore Representative:	Alastair Macdonald Alastair.Macdonald@Subsea7.com				



### **Distribution List**

A central list of recipients is maintained by Seagreen Marine Coordination, if you are not the appropriate recipient or do not wish to receive these notices please contact Marine Coordination as per the details in section 1 of this notice.



LF000009-MIP-MA-MAN-NOT-

Rev: 43

Page 19 of 20

### 6. Website

The official website for Seagreen Offshore Wind Farm can be found at

# https://seagreenwindenergy.com

This contains all Seagreen Weekly Notices of Operations and Notices to Mariners, together with a large amount of general information about the project.

There is also a Twitter feed at @seagreenwind

### **Distribution List**

A central list of recipients is maintained by Seagreen Marine Coordination, if you are not the appropriate recipient or do not wish to receive these notices please contact Marine Coordination as per the details in section 1 of this notice.

This document contains proprietary information belonging to Seagreen Wind Energy Ltd or affiliated companies and shall be used only for the purpose for which it was supplied. It shall not be copied, reproduced, disclosed or otherwise used, nor shall such information be furnished in whole or in part to third parties, except in accordance with the terms of any agreement under which it was supplied or with the prior consent of Seagreen Wind Energy Ltd and shall be returned upon request. © Copyright of Seagreen Wind Energy Ltd



LF000009-MIP-MA-MAN-NOT-

0001 Rev: 43

Page 20 of 20

# 7. Seagreen weekly vessel report.

Seagreen Offshore Windfarm Vessels & Operators

Reference to Marine Licence Conditions 3.1.2 (OWF Alpha and Bravo ML), 3.1.2 (OTA ML) and 3.1.2 (Open Cut at Landfall ML)



Insert date 11-10-21

### Vessel Data Matrix OWF/OTA/Open Cut at Landfall

No Ref	Vessel Picture	Vessel Name / Flag	Type / Function	Operator	Contact / contact details	Call sign / MMSI / IMO	LOA (m) Beam (m) Draft (m)	Date on Site	Marine Licence(s) applicable
1		MPV Sophie	Multi Purpose Vessel	Nexans AS	Per-Kristian Pederson Nexans Senior Project Engineer +47 476 40 021 Per-Kristian.Pedersen@nexans.com	LK7943 25800350	14.9m x 7m x 1m	20/08/2021	OTA ML & Open Cut at Landfall ML
2		Saipem 7000	Heavy Lift Vessel	Seaway7	Frits Van-Dorst Project Engineer +31 62972 5402	C6NO5 309461000	175m x 87m	01/10/2021	OTA ML & Open Cut at Landfall ML
3		AHT Nicobar	Tug	Seaway7	Frits Van-Dorst Project Engineer +31 62972 5402	ORRT 205684000	71m x 16m	01/10/2021	OTA ML & Open Cut at Landfall ML
4		AHT levoli Blue	Tug	Seaway7	Frits Van-Dorst Project Engineer +31 62972 5402	IBYK 247279900	70m x 15.1	01/10/2021	OTA ML & Open Cut at Landfall ML
5		AHT Eraclea	Tug	Seaway7	Frits Van-Dorst Project Engineer +31 62972 5402	IITX2 247278500	50m x 15m	01/10/2021	OTA ML & Open Cut at Landfall ML
6		AHT Carlo Martello	Tug	Seaway7	Frits Van-Dorst Project Engineer +31 62972 5402	IBCO 247266600	55.4m x 15.5	01/10/2021	OTA ML & Open Cut at Landfall ML
7		AHT Kamarina	Tug	Seaway7	Frits Van-Dorst Project Engineer +31 62972 5402	IITW2 247278400	50m x 15m	01/10/2021	OTA ML & Open Cut at Landfall ML
8		GV Renown	Guard Vessel	Seaway7	Frits Van-Dorst Project Engineer +31 62972 5402	GJLQ 235001860	14.9m x 7m	01/10/2021	OTA ML & Open Cut at Landfall ML
9		Sea Gull	Supply Vessel	Soaway7	Frits Van-Dorst Project Engineer +31 62972 5402	LAGK8 257504000	88.8m x 20m	01/10/2021	OTA ML & Open Cut at Landfall ML
10		Forties Sentinel	Supply Vessel	Seaway7	Frits Van Dorst Project Engineer +31 62972 5402	2IGM9 235109554	61m x 15m	01/10/2021	OTA ML & Open Cut at Landfall ML
11		Wem 4	сту	Seaway7	Frits Van-Dorst Project Engineer +31 62972 5402	MIZP8 232035358	25mx7m	06/10/2021	OTA ML & Open Cut at Landfall ML
12		Seacat Volunteer	сту	SWEL	Graeme Watters Lead Marine Coordinator +44 (0) 7932 229828	2HCP6 235102528	25.1mx 8m	15/10/2021	OTA ML & Open Cut at Landfall ML
13		Havila Phoenix	MultiPurpose Offshore Vessel Pre-lay Grapnel Run	Nexans AS	Per-Kristian Pederson Nexans Senior Project Engineer +47 476 40 021 Per-Kristian.Pedersen@nexans.com	LAMQ8 257721000	127.4m x 23.5m	16/10/2021	OTA ML & Open Cut at Landfall ML